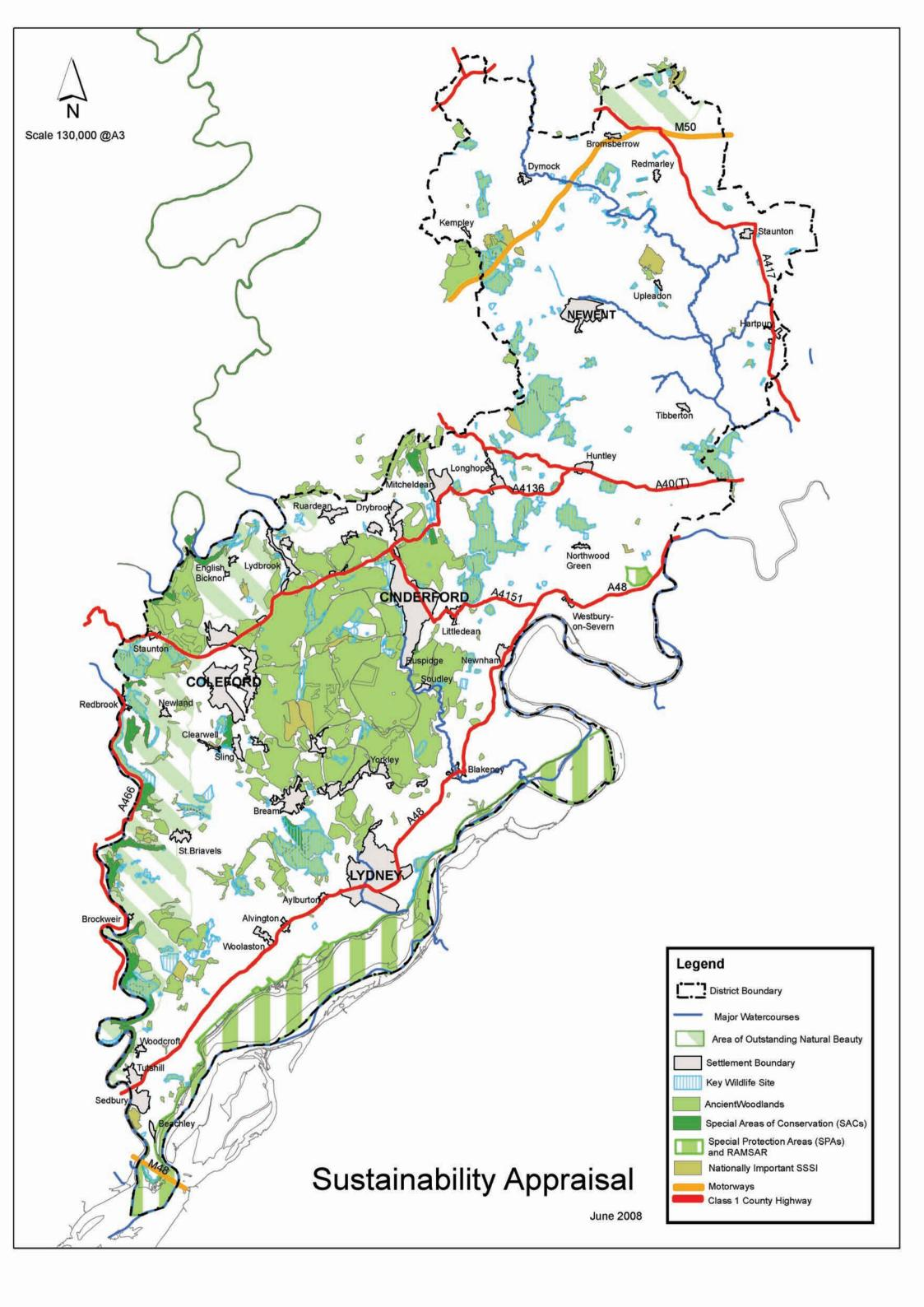
Sustainability Appraisal for the Allocations Plan – APPENDIX 3B MAPS (A3) (Publication Version March 2015)

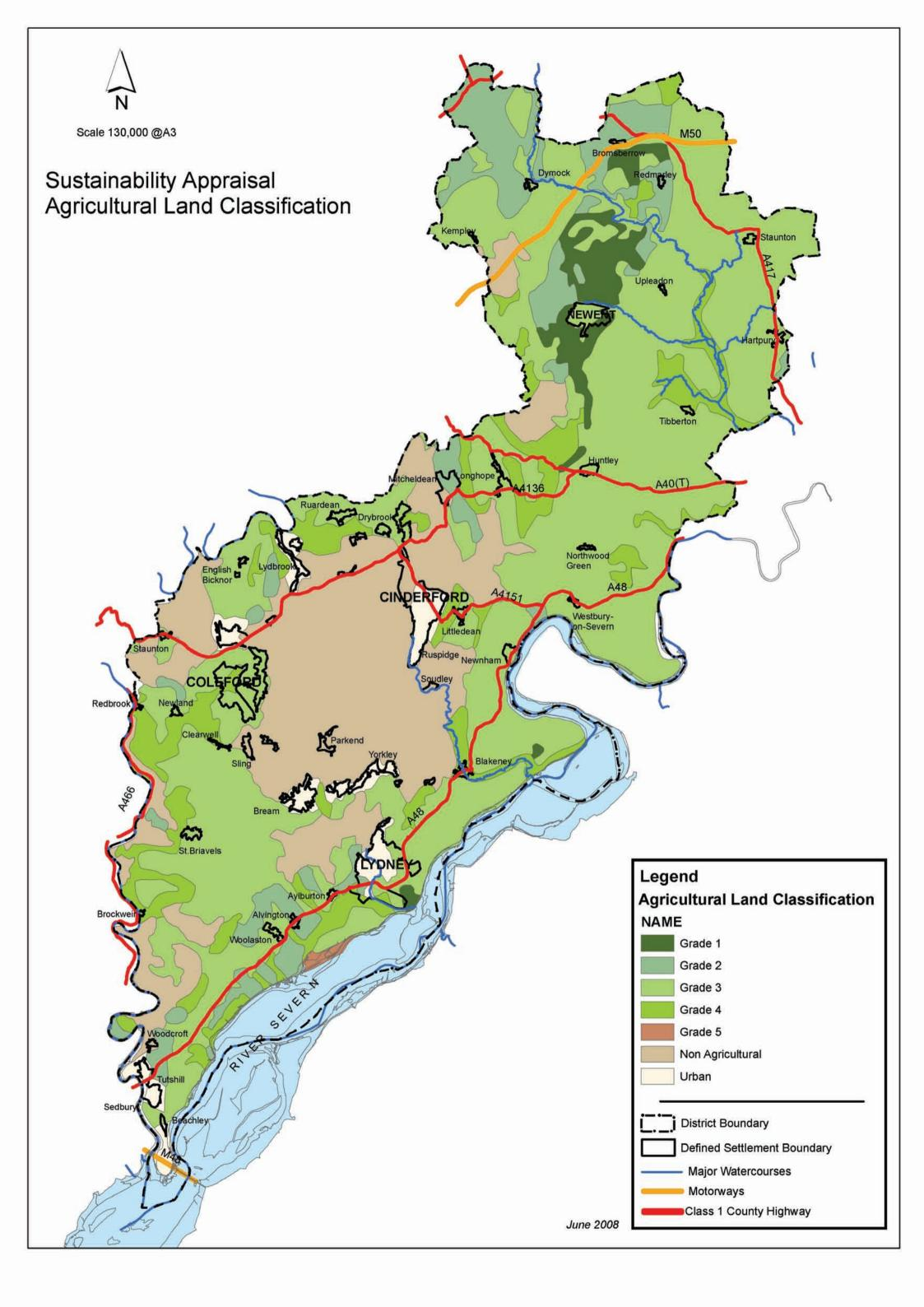


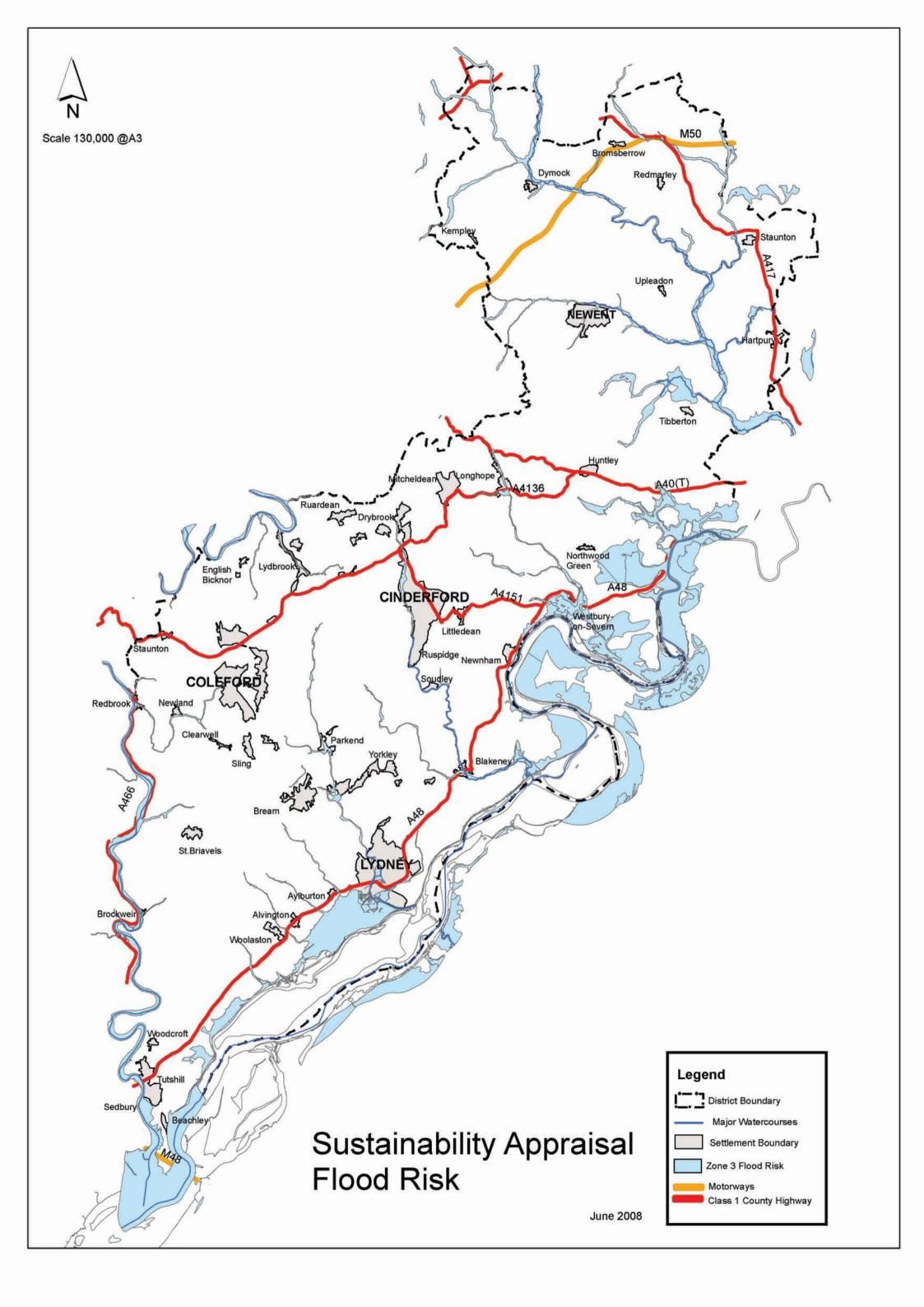
— DISTRICT COUNCIL —

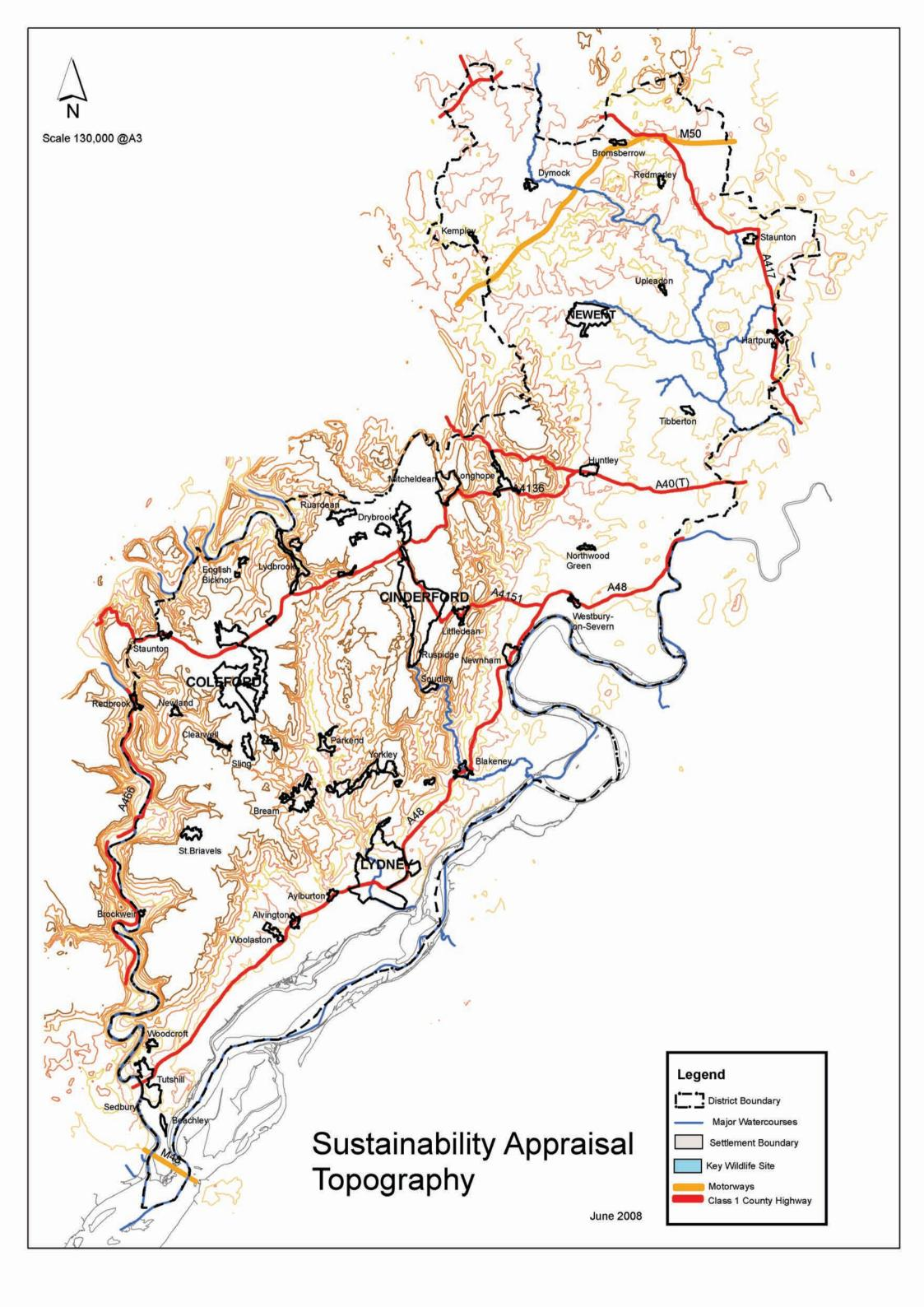
Contents

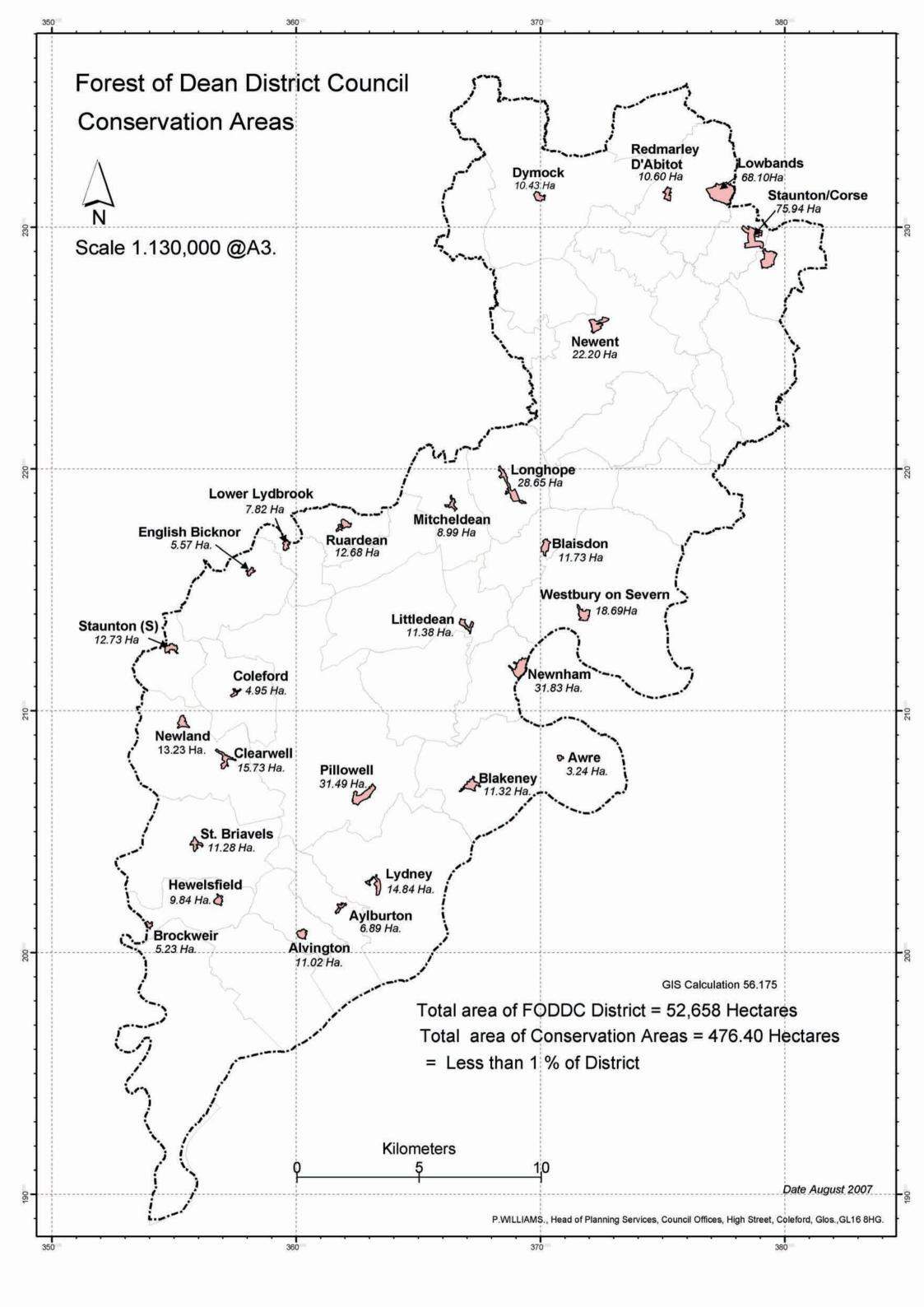
1 Sustainability Appraisal Map	
2 Sustainability Appraisal: Agricultural Land Classification Map	3
3 Sustainability Appraisal: Flood Risk Map	4
4 Sustainability Appraisal: Topography Map	Ę
5 Sustainability Appraisal: Conservation Areas Map	6
6 Sustainability Appraisal: Landscape Character Types Map	7
7 Sustainability Appraisal: Cinderford Map	8
8 Sustainability Appraisal: Coleford Map	ç
9 Sustainability Appraisal: Lydney Map	10
10 Sustainability Appraisal: Newent Map	11
11 Sustainability Appraisal: Cinderford Historic Sites Map	12
12 Sustainability Appraisal: Coleford Historic Sites Map	13
13 Sustainability Appraisal: Lydney Historic Sites Map	14
14 Sustainability Appraisal: Newent Historic Sites Map	

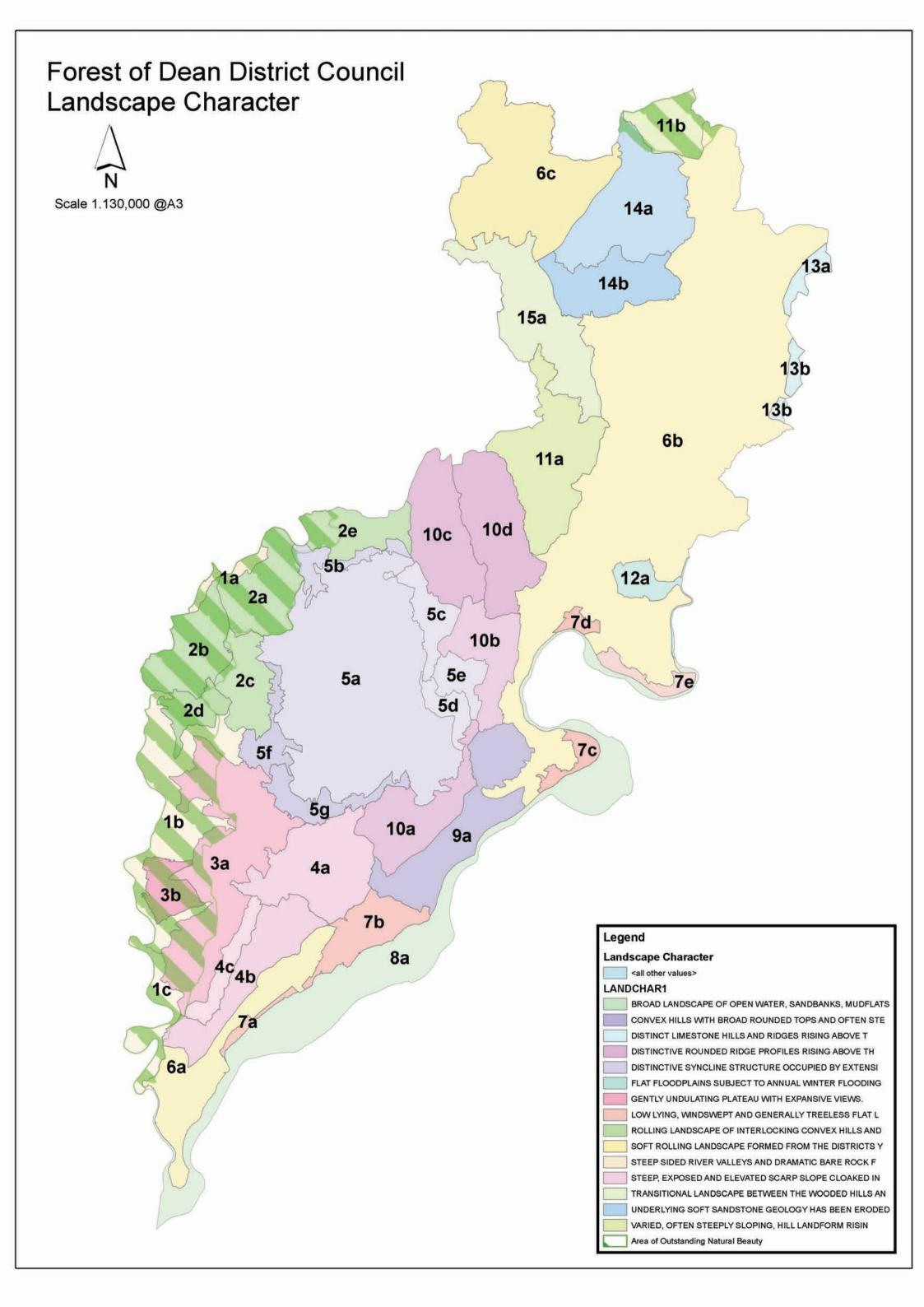


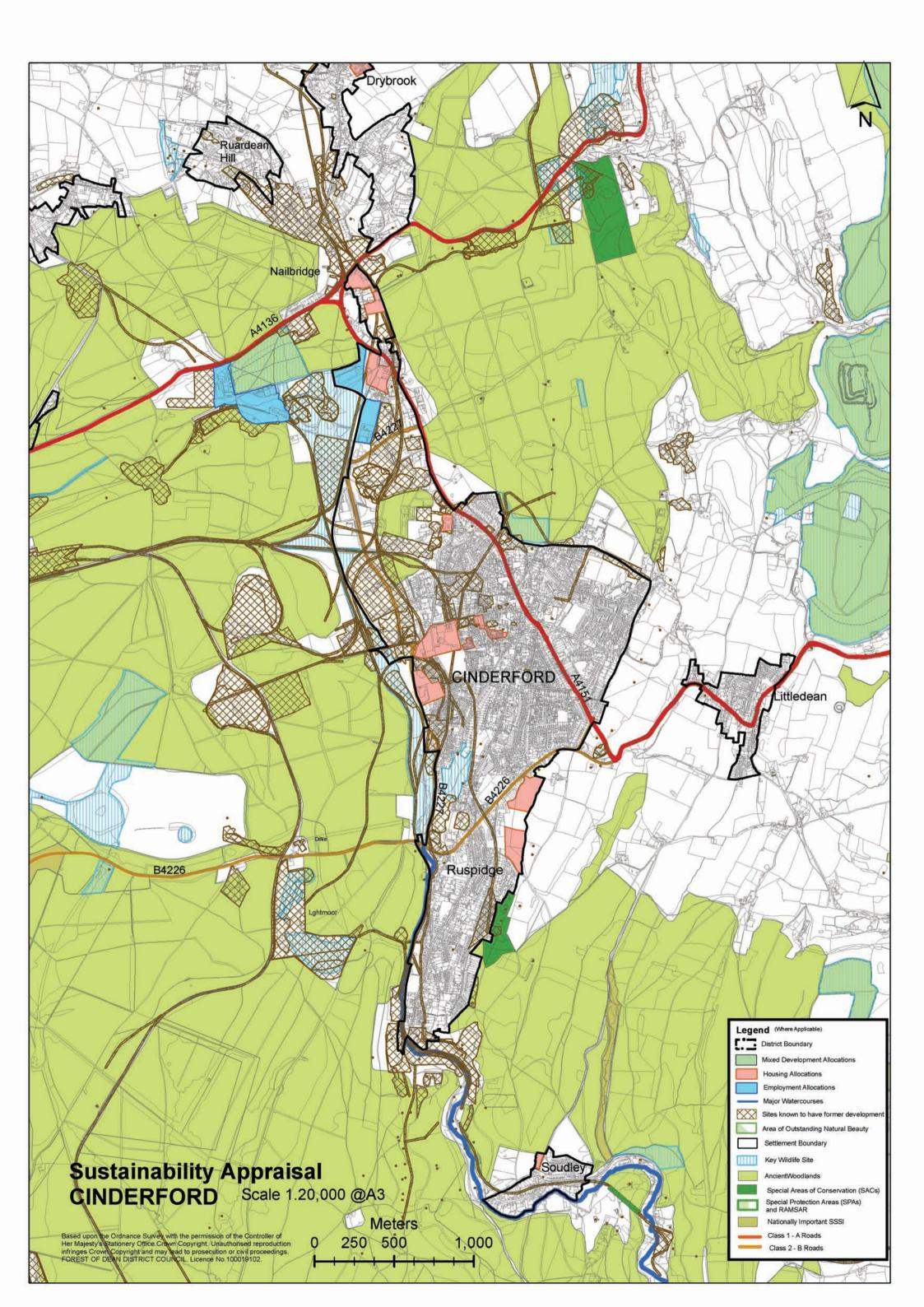


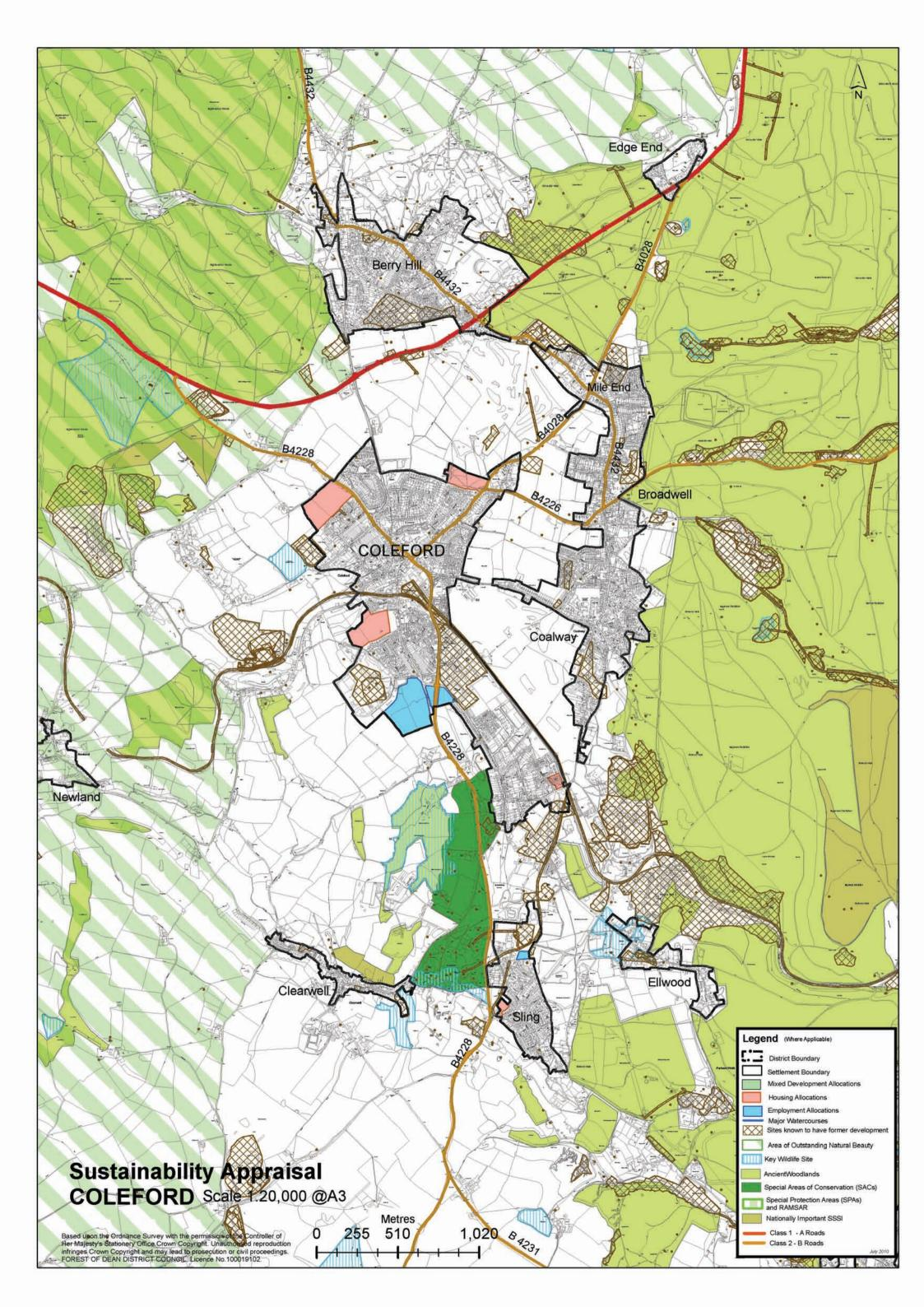


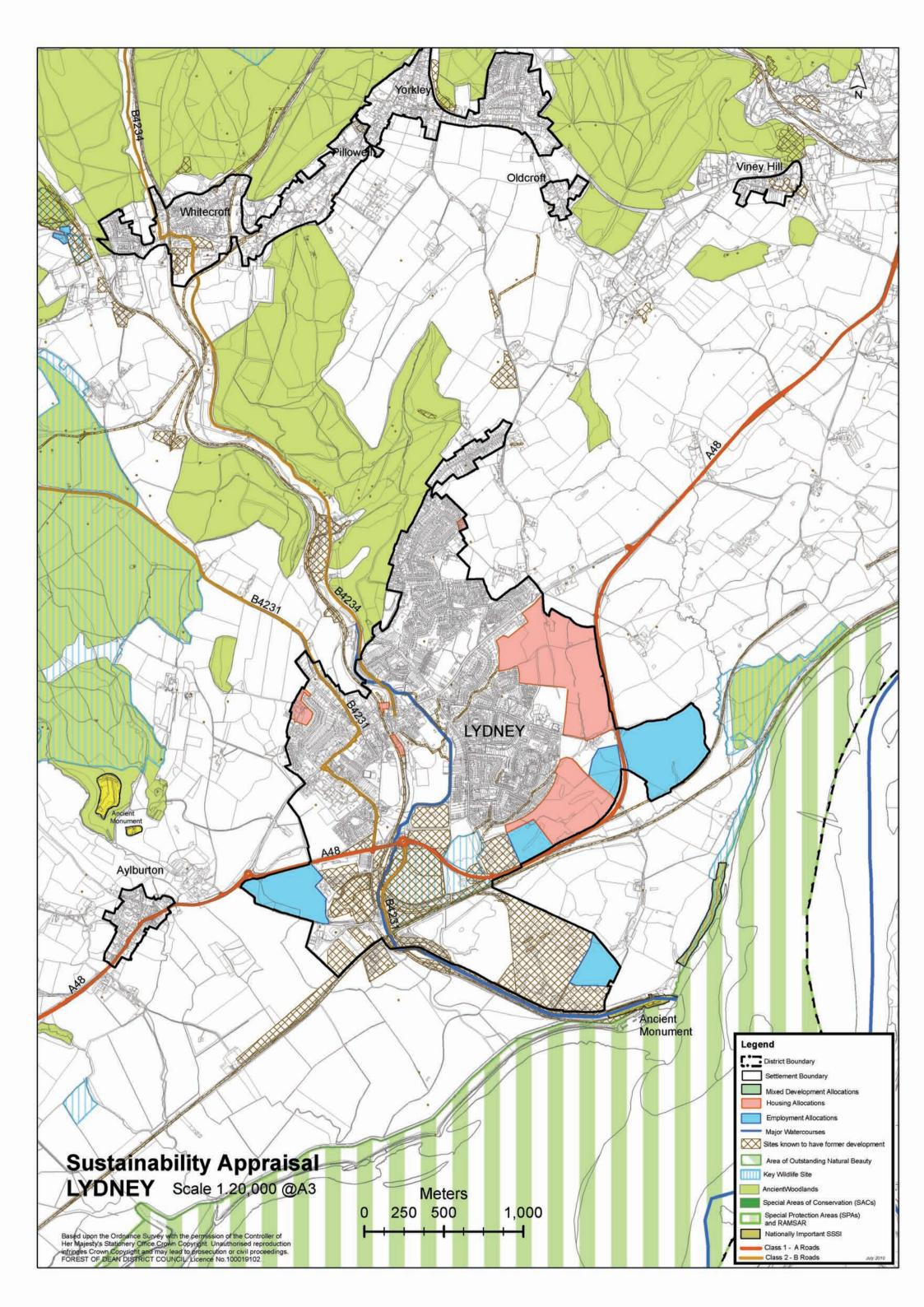


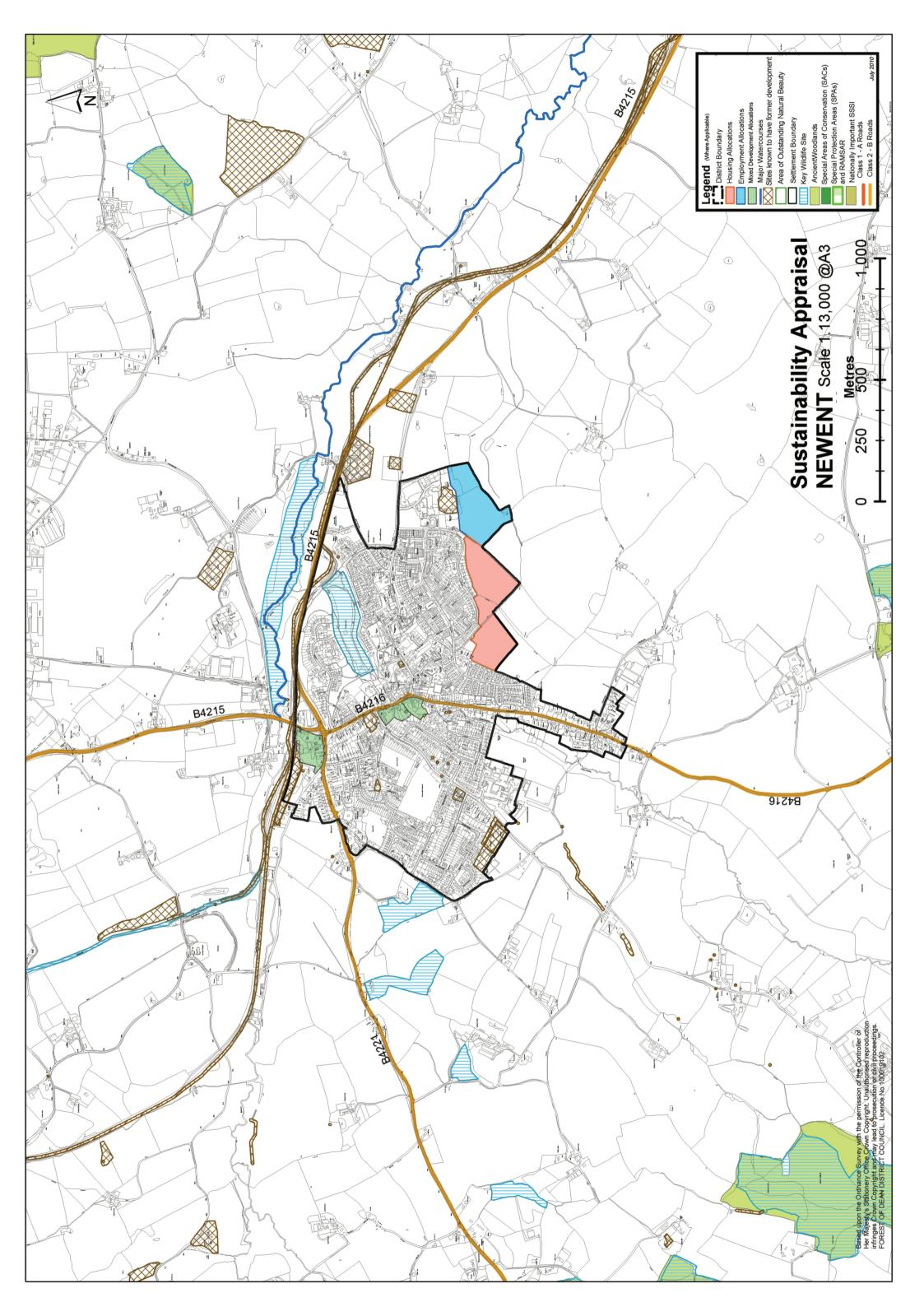


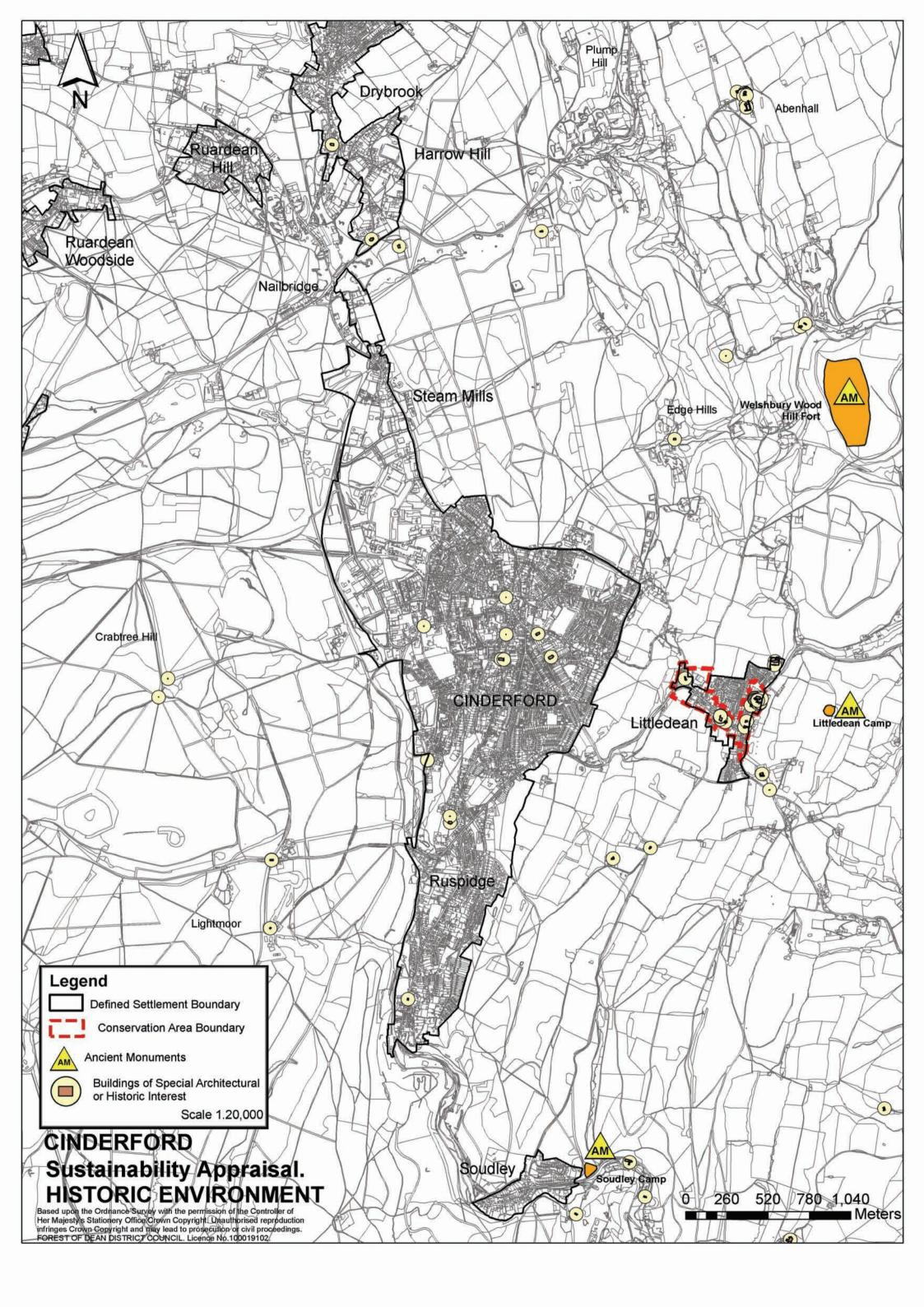


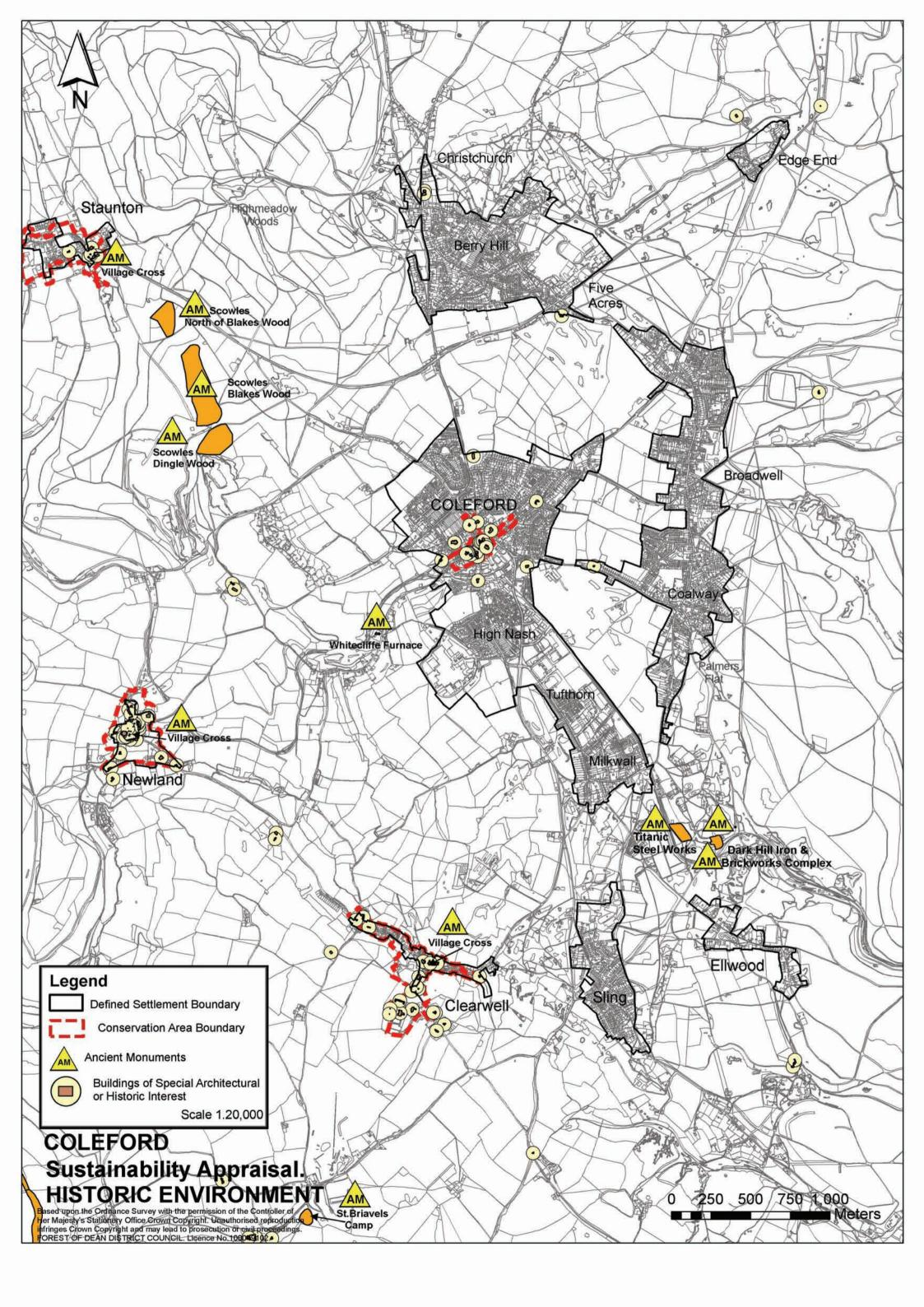


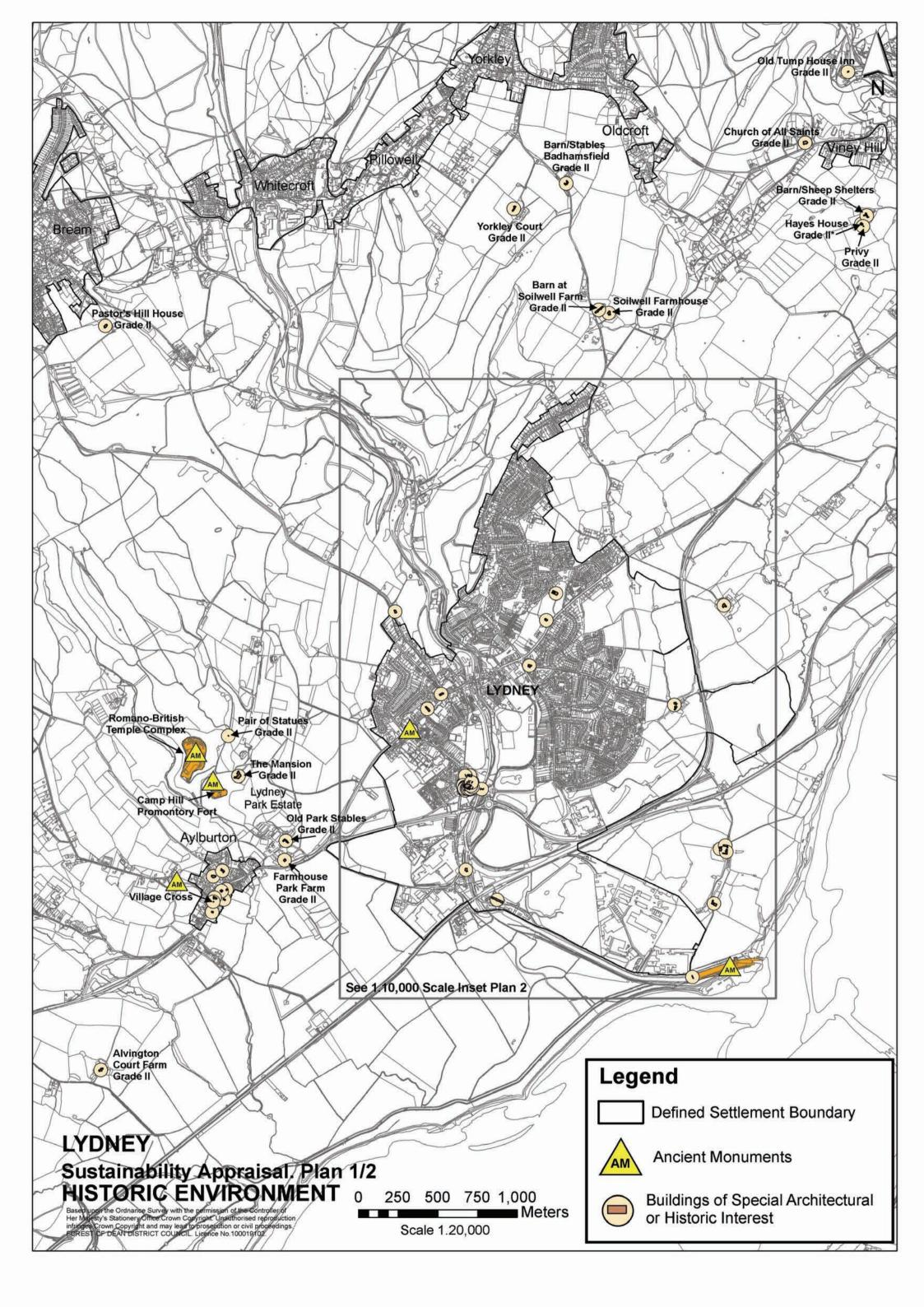


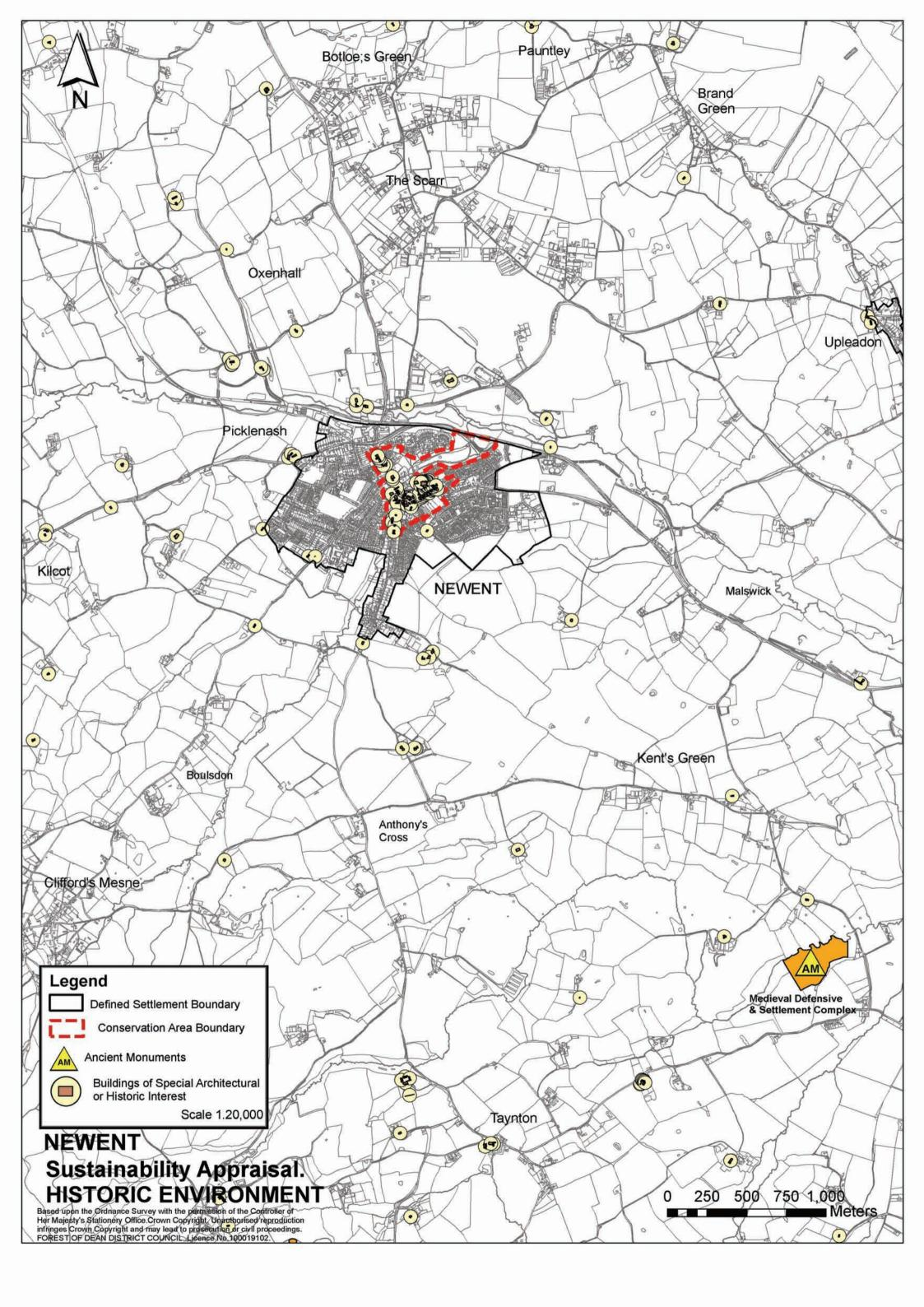












Sustainability Appraisal for the Allocations Plan Publication Version Appendix 3b Maps Forest of Dean District Council	
l l	